NAVIGATION (if equipped)

Entering a Destination Using Voice Commands

Set a destination using a street address. For other destination options, see the Navigation Manual.

Press and release the Talk button before you give a command.

I. **Say** "Display menu." **Say** "Address."



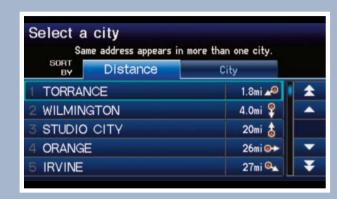
4. Say the entire street address number, followed by "OK" if necessary. For example, "1-2-3-4 OK.'



2. **Say** "Street," then **say** the street name on the next screen. Do not include the direction (N, S, E, W) or type (St., Ave., Blvd., etc.).



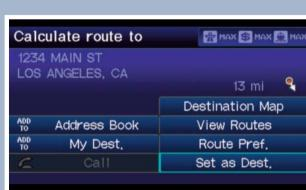
5. If the street address is in more than one city, a list of city names appears. Say the number next to the city you want to select.



3. A list of street names appears. Say the number next to the street you want to select.



6. The system displays the "Calculate route to" screen. Say "Set as destination" to set the route.



NOTE: If menu options are grayed out, they are only available using voice commands. It is recommended that you enter your destination before driving or when the vehicle is stopped.

Real-time navigation system uses GPS and a map database to show your current location and help guide you to a desired destination.

Using the Find Nearest Command

Find a nearby point of interest, such as a gas station, movie theater, restaurant, etc.

Press and release the Talk button before you give a command.

I. From the map screen, say "Find nearest ATM." 3. **Say** the number next to the





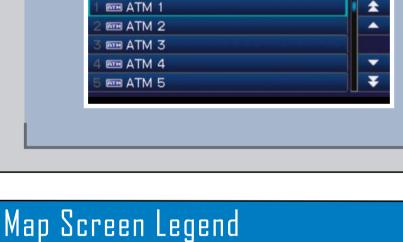
Select a place 12345 N ATM1 AVE, CITY, STATE

shortest distance to destination.

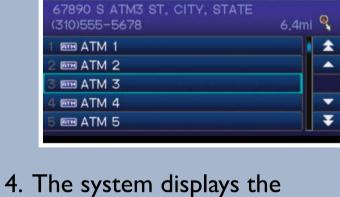
1,4mi 🔑

2. A list of the nearest ATMs in

your area is displayed by

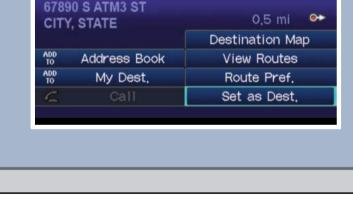


destination you want to select. Select a place

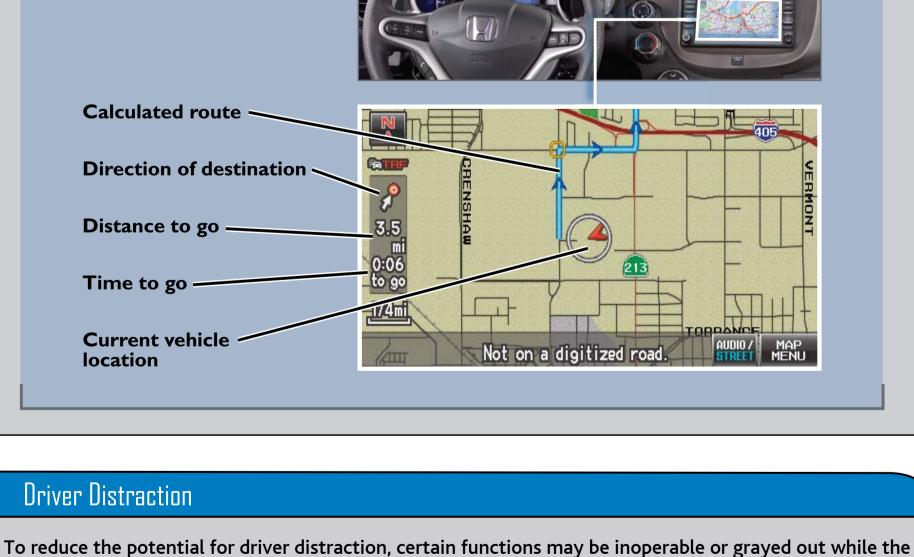


"Calculate route to" screen.

Say "Set as destination" to set the route. Calculate route to MAX S MAX MA **ABCDE BANK**



Restriction Level While Driving



vehicle is moving. You may have to use voice commands, stop or pull over to perform the function.

Route add waypoint

Function

The chart below shows a list of some operations that are restricted while the vehicle is moving.

Navigation System

| Navigation System | |
|------------------------------|--|
| Address | Voice command only |
| Place category | Not restricted |
| Place category scroll | Voice command only. Limited to three screens |
| Place name | Voice command only |
| Go home | Not restricted |
| Previous destination | Not restricted |
| Previous destination scroll | Voice command only. Limited to three screens |
| Address book | Not restricted |
| Address book scroll | Voice command only. Limited to three screens |
| Place phone number | Voice command only |
| Coordinate | Voice command only |
| Intersection | Voice command only |
| Map scroll | Limited use |
| Map point set as destination | Restricted |
| Destination list edit | Restricted |
| Route avoid street | Restricted |

Restricted